
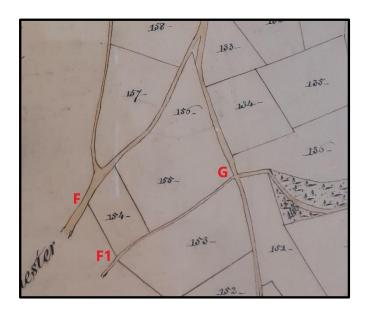
#### (i) Sparkford Tithe Map (1839)

Source: reproduced by the kind permission of the South West Heritage Trust Reference: SHC D/D/Rt/M/75 and SHC D/D/Rt/A/75



The tithe map with red letters added to mark the application route





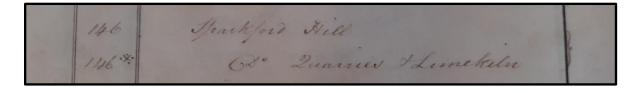
Section of the map with red letters F, F1 and G added to mark the application route.



Apportionment book entries for apportionments 153, 154 & 155




Apportionment book entry for apportionment 144



Apportionment book entry for apportionment 146

## (ii) Queen Camel Tithe Map and Apportionment (1842)

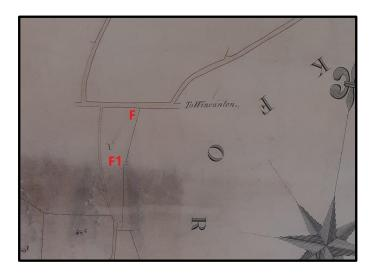
Source: reproduced by the kind permission of the South West Heritage Trust Reference: SHC D/D/Rt/M/377 and SHC D/D/rt/A/377




## Map title and certification



The tithe map with red letters added to mark the application route



Section of the map with red letters F and F1 added to mark the application route




Apportionment book entry for apportionment 1

#### (iii) Queen Camel Tithe Map (1924)

Source: reproduced by the kind permission of the South West Heritage Trust

Reference: SHC D/D/Rt/M/377A



# Map key



Tithe map with red letters added to mark the application route



Section of the map with red letters F, F1 and G added to mark the application route